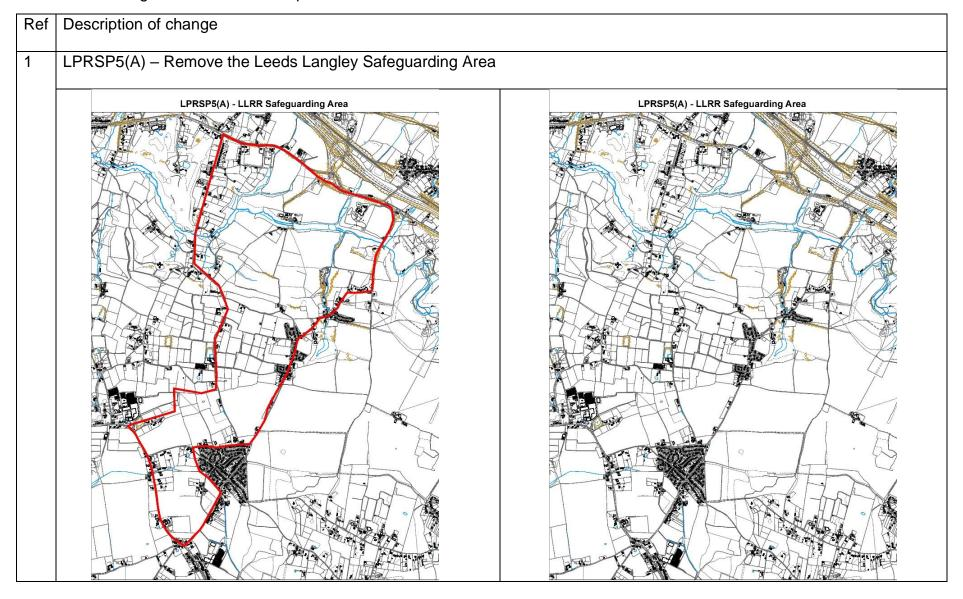
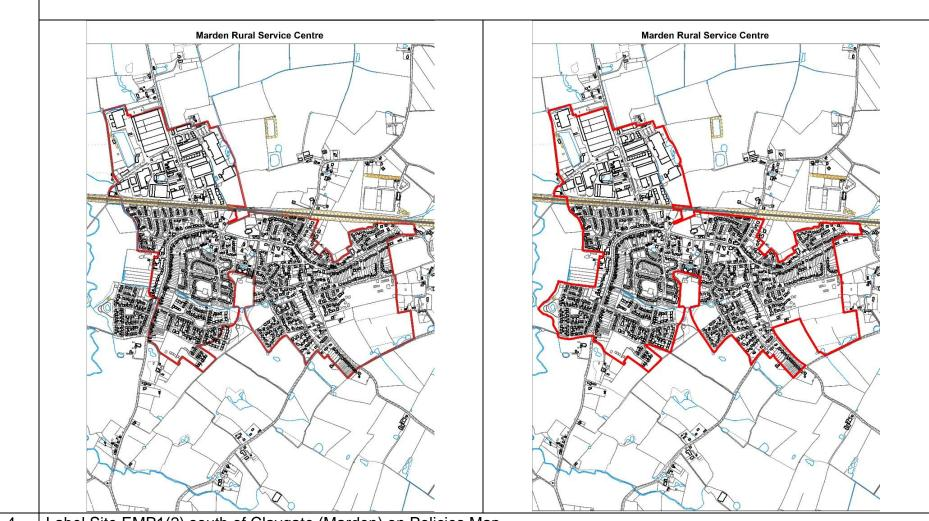
Schedule of Proposed Policies Map Modifications to the Regulation 19 Maidstone Local Plan Review Post Stage 2 Examination Hearings

September 2023

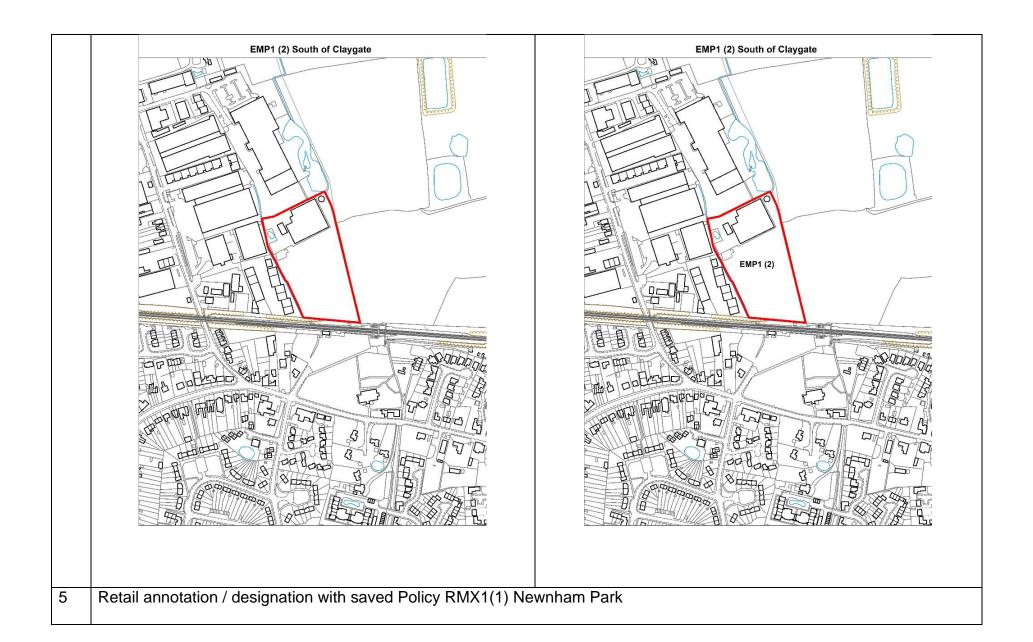
Schedule of changes to the Policies Map

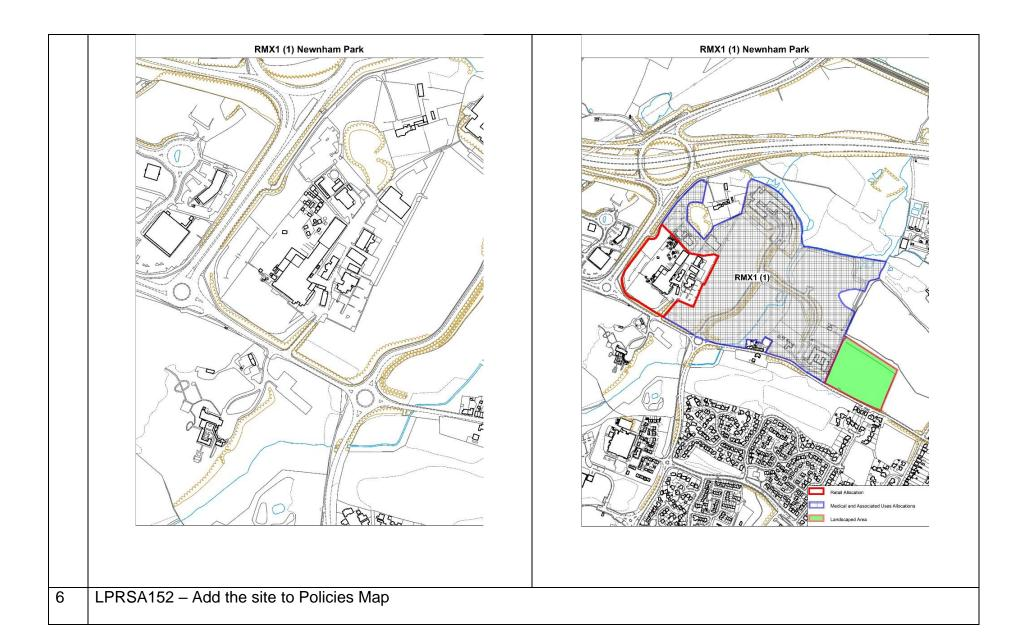


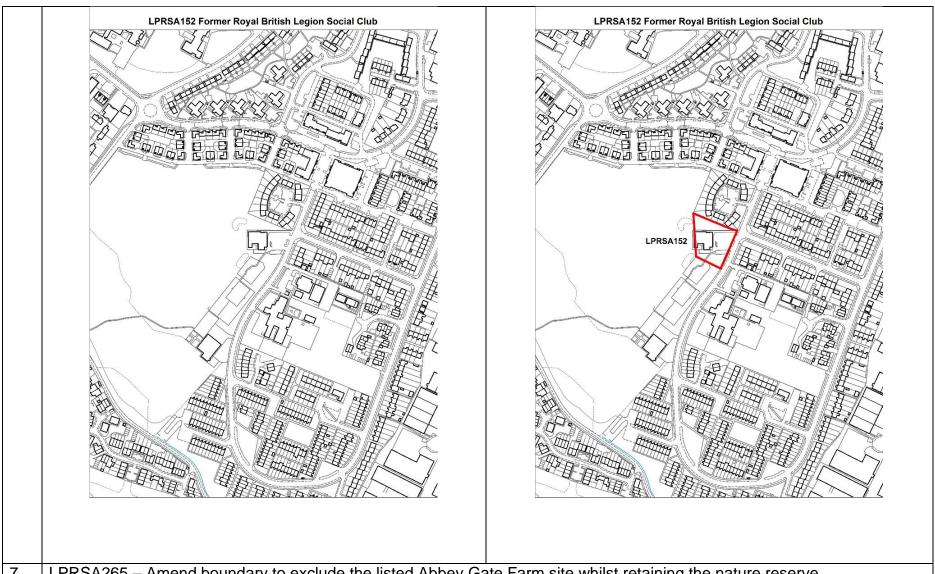
2 LPRSP6(e) - The Policies map showing the settlement boundary for Marden will be amended to tightly reflect the site allocation LPRSA295



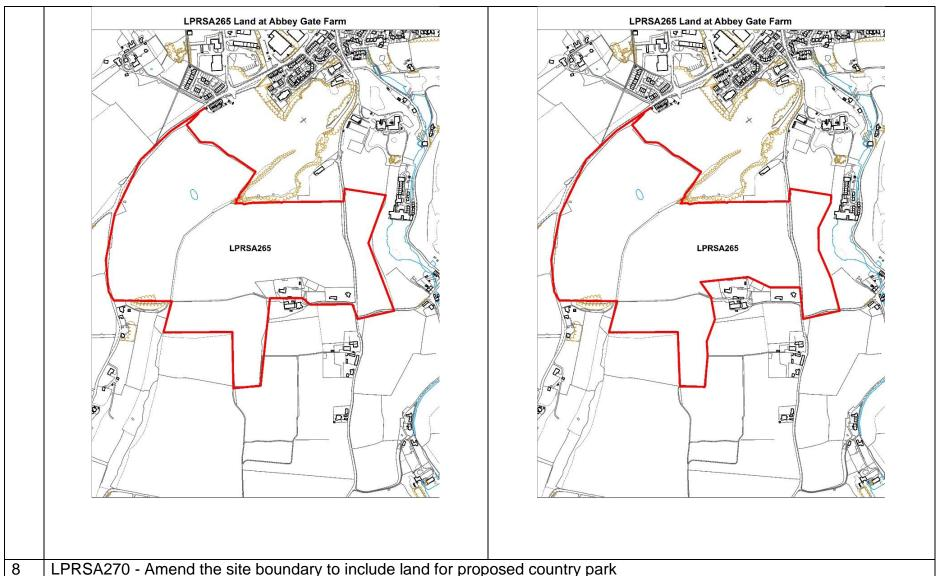
Label Site EMP1(2) south of Claygate (Marden) on Policies Map



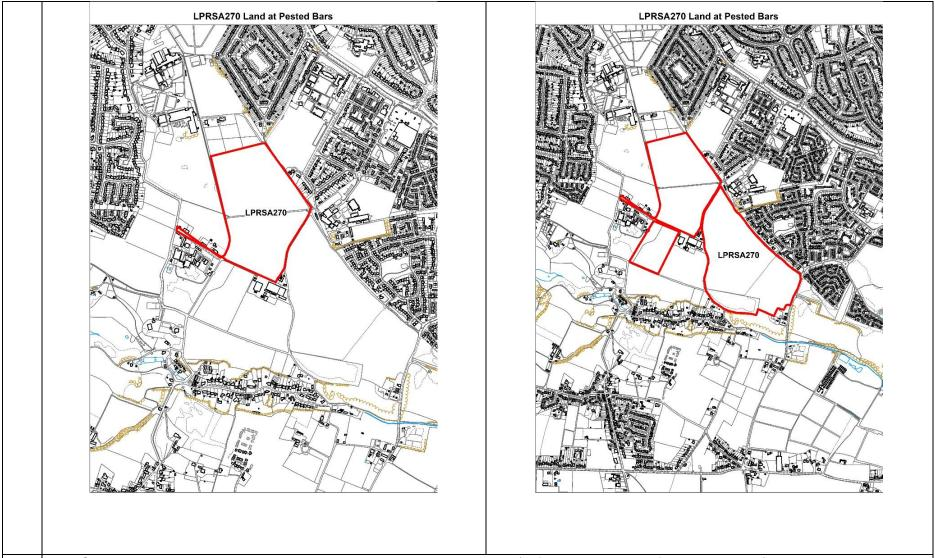




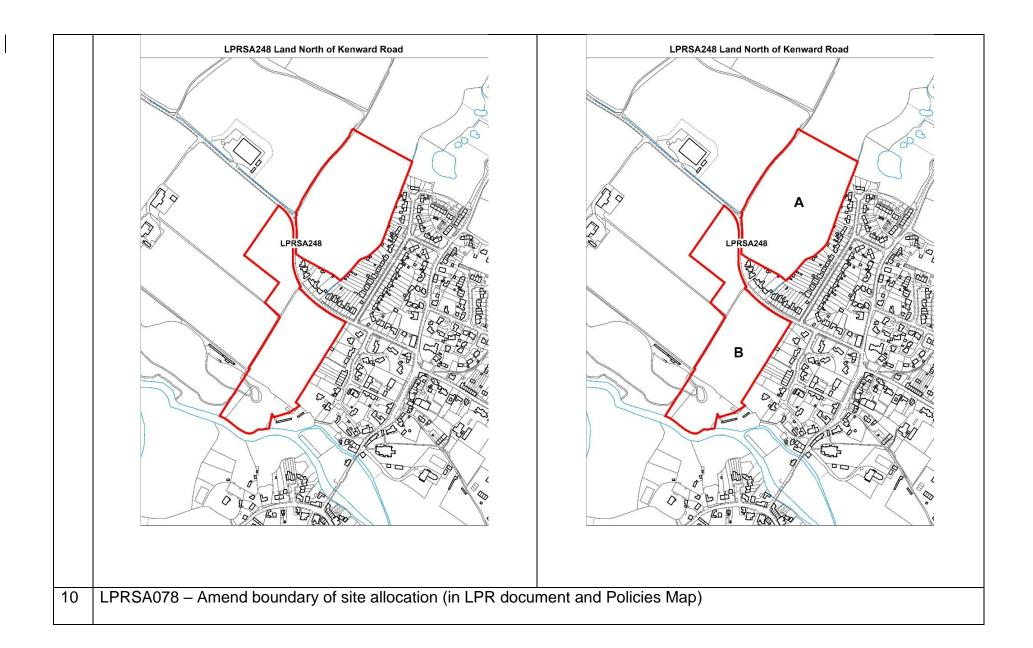
LPRSA265 – Amend boundary to exclude the listed Abbey Gate Farm site whilst retaining the nature reserve

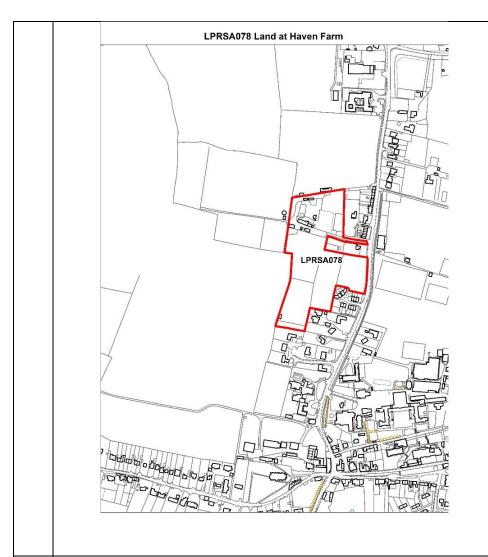


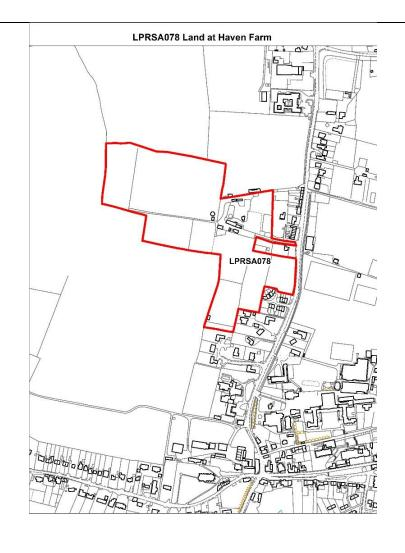
LPRSA270 - Amend the site boundary to include land for proposed country park



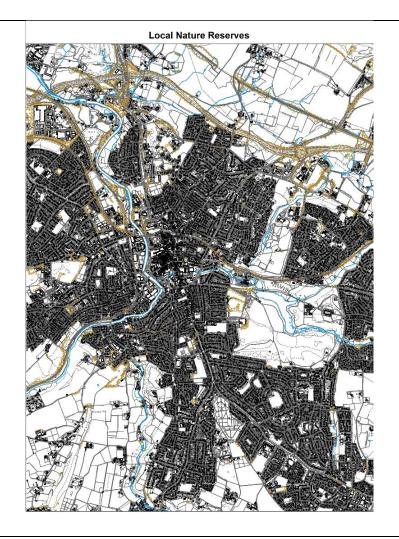
LPRSA248- Policies Map amended to show development parcels (A for residential, B for open space)

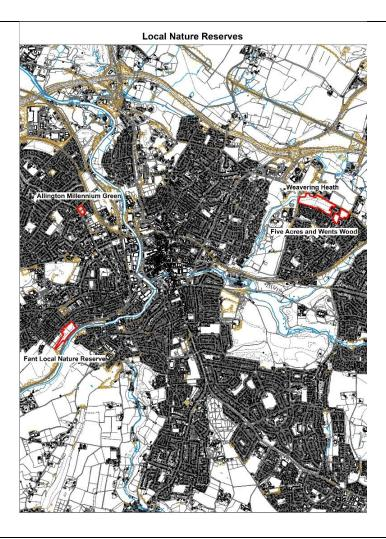






11 Add boundaries for newly declared Local Nature Reserves: Allington Millennium Green, Fant, Weavering Heath Five Acre and Wents Wood.





12 East Farleigh has a defined settlement boundary on the Policies Map, and this will be added to the LPR document for clarity.

